"BABEŞ – BOLYAI" UNVESITY OF CLUJ – NAPOCA FACULTY OF GEOGRAPHY DEPARTMENT OF HUMAN GEOGRAPHY

DOCTORAL DISSERTATION

PLEASURE SPORTIV TURISM IN CENTRAL GROUP OF EASTERN CARPATHIANS

- Rezume -

SCIENTIFIC COORDONATOR,
PROF. UNIV. DR. CIANGĂ NICOLAE

GRADUATE, **SZABÓ BARNA**

CLUJ NAPOCA 2010

TABLE OF CONTENTS

INTRODUCTION

Introduction
General aspects of Tourism, Sports Tourism and Leisure Tourism
Knowledge stage of the studied Research Field
General characteristic features of the Central Group of the Eastern Carpathians and
region enclosure.
CHAPTER I
Evolution of the Leisure and Sports Tourism in Romania
I.1.Historical records attesting the evolution of the Romanian Leisure
Tourism
I.2. Evolution of Winter Sports
I.2.1. Appearence of skiing activities in Romania
I.3. Evolution of Extreme Sports in Romania
ATT 1 TOTAL TOTAL
CHAPTER II
Tourist potential of the Central Group of the Eastern Carpathians
II.1. Geology of the Central Group of the Eastern Carpathians
II.1.1. Geology of the volcanic mountains
II.1.1.1 Tourist potential of the volcano relief
II.1.2. Geology of the limes, conglomerates and arenites
II.1.2.1. Tourist potential of the relief of limes, conglomerates and arenites
II.1.3. Tourist potential of the relief of alpine glaciers.
II.1.4. Tourist potential of the Carpathian Valleys
II.2 Tourist potential of the climate and the bioclimate
II.2.1. General characteristic features of the basic climate elements of the Central
Group of the Eastern Carpathians
II.2.1.1. Temperature.
II.2.1.2. Precipitation.
II.2.1.3. Cloudiness
II.2.1.4. Winds.
II.2.1.5. Thermal comfort index.
II.3. Hydrographic potential of the Central Group of the Eastern CarpathiansII.4. Tourist potential concerning the vegetation of the Central Group of the Eastern
Carpathians
II.5. Tourist potential concerning the fauna of the Central Group of the Eastern
Carpathians
II.6. Access to the Central Zone of the Eastern Carpathians
II.7. Parks and Reservations in the Central Zone of the the Eastern Carpathians
II.7.1. Natural Reservation
II.7.1.1 Reservations in the Călimani Mountains
II.7.1.2. Reservations in the Gurghiului Mounatins
II.7.1.3. Reservations in the Guightutu Mountains
11. / . 1. 3. NOON VARIOUS III HIG HALKIII WIUUIIIAIIIS

II.7.1.4. Reservations in the Perşani Mountains	73
II.7.1.5. Reservations in the Giumalău – Rarău Mountains	76
II.7.1.6. Reservations in the Giurgeului Mountains	76
II.7.1.7. Reservations in the Ceahlău Mountains	77
II.7.1.8. Reservations in the Hăghimaş Mountains	77
II.7.1.9. Reservations in the Nemira Mountains	78
II.7.1.10 Reservations in the Goşmanu – Tarcău Mountains	79
II.7.2. Impact of the National Parks and reservations on the Leisure and Sports	
Tourism	79
CHAPTER III	
General infrastructure for the Leisure and Sports Tourism in the Central Group of	
the Eastern Carpathians.	81
III.1. Place and role of the general infrastructure as a decisive factor for tourism	
planning, land development and exploitation	81
III.2. Presentation of the general touristic infrastructure evolution	83
III.3. Communications infrastructure	90
III.3.1. Road transport	91
III.3.2. Railway transport	97
III.3.3. Cable transport (mechanical)	99
III.4. Lodging units structure, size and territorial repartition	102
III.4.1. Principal lodging categories	103
III.4.1.1. Hotels	103
III.4.1.2. Villas	107
III.4.1.3. Pensions.	108
III.4.1.4. Motels (Touristic Rest-Houses)	110
III.4.1.5. Chalets	111
III.4.1.6. Camping (Touristic Resting Places)	113
III.4.1.7. Holliday Houses, Key Houses	114
III.4.1.8. School-Camps	115
III.4.1.9. Shelters and Refuges	115
III.4.1.10.Hostels.	116
III.4.2. Lodging Territorial Repartition	119
CHAPTER IV	
IV.1. Tourist Traffic	122
CHAPTER V	
Exploitation forms defined by the Leisure and Sports Tourism	134
V.1. Leisure and Sports Tourism in the mountains	134
V.1.1. Summer Sports Tourism Activities	138
V.1.1.1. Trekking, Hiking Tourism	138
V.1.1.2. Alpinism Tourism.	152
V.1.1.3. Speotourism	169
V.1.1.4. Mountain Biking	198
V.1.1.5. Rafting.	199

V.1.1.6. Canyoning	202
V.1.1.7. Windsurfing	204
V.1.1.8. Diving	204
V.1.1.9. Equestrian Tourism	205
V.1.1.10. Paragliding.	207
V.1.1.11. Outdoor Challenge, Eco Challenge	209
V.1.2. Winter Sports Tourism Activities	210
V.1.2.1. Alpine Skiing and Snowboarding	210
V.1.2.2. Nordic Skiing.	217
V.1.2.3. Ski de Fond.	217
V.1.2.4. Extreme Skiing.	217
V.1.2.5. Snow Racket Hiking.	218
V.1.2.6. Ice Climbing.	218
V.1.2.7. Dog Sledding	219
V.2. Adventure Tourism	220
CHAPTER VI	
Economic Aspects of the Leisure and Sports Tourism	223
VI.1. Necessary Equipment for practicing Leisure and Sports Tourism	223
Leisure and Sports Tourism Costs	223
CHAPTER VII	•••
Ecological and Legislative Aspects of the Leisure and Sports Tourism	230
VII.1. Ecological Aspects of the Leisure and Sports Tourism	230
VII.2. Legislative Aspects concerning the Leisure Activities and the Environmental	222
Protection	232
VII.3. Mountain Environment Protection	234
CHAPTER VIII	
Tourism planning and land development models for the Leisure and Sports Tourism.	237
VIII. 1. Tourism planning and land development models for the Leisure and Sports	237
Tourism	
VIII. 2. Autochthonous model for Tourism and Leisure Sports in the Cheile	
Bicazului zone and its precincts	238
VIII.2.1. Tourism and Leisure Sport potential in the Cheile Bicazului zone and its	
precincts	240
VIII.2.2. Infrastructure of the Leisure and Extreme Sports Special Branch	240
CHAPTER IX	
IX. Regional division of the Central Zone of the Eastern Carpathians for the Leisure	2.42
and Sports Tourism	243
CHAPTER X	
Conclusions şi and development perspectives	251
LITERATURE	260

Keywords: tourism, leisure tourism, sports tourism, tourist potential, Central Group of the Eastern Carpathians, tourism evolution, lime relief, volcano relief, climate potential, hydrographic potential, National Park, infrastructure, ways of communication, lodgings units, tourist traffic, Summer Sports Tourism, Winter Sports Tourism, hiking, alpinism, climbing, speotourism, mountain-biking, canyoning, rafting, paragliding, Equestrian Tourism, skiing, snowboarding, economic aspects, ecologic aspects, tourism planning and land development models, touristic regional division

Introduction

The Romanian Leisure and Sports Tourism along with the economic and social development went from strength to strength. An important aspect represents the demand and intention of the autochthon population, the certain need of the powerful public awareness, so every inhabitant should contribute to the "general cleanliness", the preservation of the archtictonical and cultural traditions, the assurance of a congenial psychosocial climate, the politeness and the straight communication by means of foreign languages. The fundamental ideea is that if a tourist arrives to a certain region it will consume and therefore there will always be repercussions on all social levels. The relief of this area presents all the necessary components for the Sports, Ecological, Cultural, Scientific Tourism (beeing in full growth).

This PhD-Thesis in Tourism Geography has been written according to a conceived original model that encloses an ample scientific approach structured in ten chapters.

The chapters of the present thesis are:

Introduction – The introductive chapter states the arguments for the choice of the thesis Topic, presents the localization of the region submitted in the problem statement and it defines accurately the Central Zone of the Eastern Carpathians, limits directed by Pop, Gr. P. (2006) "Carpathians and Subcarpathians in Romania, Second Edition Revised and Enlarged."

Chapter I - Evolution of the Leisure and Sports Tourism in Romania – this chapter presents certain historical records concerning the evolution of the Leisure and Sports Tourism starting with the oldest known attestations of these activity practices in our country. The first registrations are from 130 A.D. that attest the early presence of the Balneal Toursim by reason of the thermal baths. As to the sports records, the Description of Sarmatian Europe (Sarmatiae

Europeae descriptio), a chronicle published by the Italian chronicler, Alexander Guagnini, in 1578 (in Cracow) must be emphasized. This "descriptio" informs about the skiing activity in the chapter - that describes the Carpathian lands with their forests and - that refers to the inhabitants of Ceremes. The "boundary stone" in the evolution of the Leisure Tourism represents certainly the establishment of the royal family's summer residence in Sinaia. After the edification of the Castle Peleş in 1875 Sinaia became city in 1885 and therewith the first Carpathian Health Resort Center. Leaping forward in time another important record must also be adverted, namely the worldwide appearance of the extreme sports in the 1980's and its attendance in our country after 1990.

Chapter II - Tourist potential of the Central Group of the Eastern Carpathians – the second chapter focuses on the term Tourist Potential and defines it – by quoting N. Ciangă (N. Ciangă, 2006) - as "a complex of natural and anthropic attraction factors exploited through the tourism planning and land development that engender tourist fluxes with destination areas where the tourist product (resulted by the given potential and its arrangement) is consumed in a particular manner". Hereinafter the geologic, climate and bioclamte potential is presented where the objective focuses on the temperature, precipitations, nebulousness, wind velocity, thermal comfort index, factors that influence the tourist flux in a specific period as the hydrographic potential with its rivers, lakes and mineral springs; vegetation potential and fauna potential. The National Parks and Natural Reservations of the studied geographical zone are also presented due to the fact that they have a defining impact on the Leisure and Sports Tourism in the mountains.

Chapter III - General infrastructure for the Leisure and Sports Tourism in the Central Group of the Eastern Carpathians — this chapter presents the infrastructure of the communications and lodging units. The material basis and infrastructure embraces the entirety of the lodging-, therapeutic-, leisure-, public alimentation- and communication means in order to satisfy the tourist demand. The material basis sets the objective for the subjects that in a certain preset period exploit the components of the natural or anthropic tourist capital background. The communications infrastructure is developed but not well sustained. By reason of the regional population, the localities (municipalities, cities, communes, villages) are defined by a rich communications network. Hence the european-, national-, county-, commune-, intercommune-roads, logging roads, paths and trails surround the studied area. The lodging units structure is

divided into the following categories: hotels, pensions, motels, chalets, camps, villas, campings, hostels, shelters and refugees. These lodging units are included and studied in this thesis. The scientific work mentions 26930 lodging-places allocated in the lodging units of the Eastern Carpathians and defines them as follows:

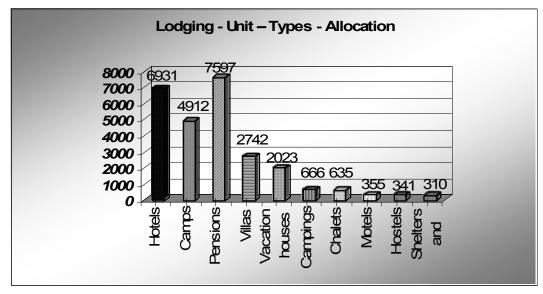


Fig. nr. 1 - Lodging - Unit - Types - Allocation

Whereby the territorial allocation of these units represents a research work, an important part of this thesis that attests the:

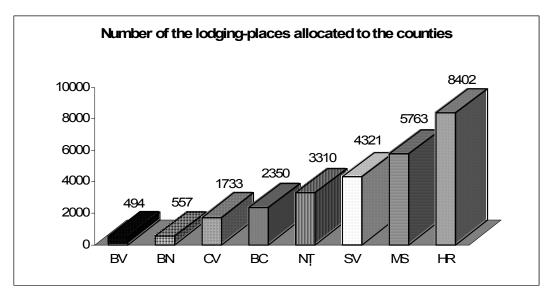


Fig. nr. 2 – Number of the lodging-places allocated to the counties This research shows that the most lodging places are found in Harghita County -hereby the fact must be mentioned that the whole area of the Harghita County is part of the studied

Eastern Carpathians. The counties Mureş and Neamţ are also included in this thesis because of their health and balneary stations and municipalities that represent in important tourist starting point for the studied region.

Chapter IV – *Tourist Traffic* – the fourth chapter presents the results of a research work based on a special questionnaire that was applied to the tourists in two different tourist attraction zones. The first attraction point is the Red Lake (Lacul Roşu), a station of international interest and the second one is the Şugău Cave, a tourist objective of local interest. The results were compared considering the following factors: age, provenance, scholar eductaion, professional situation, objective-media, conveyance, lodging units etc.

Analyzing the results the conclusion came out that the two tourist objective points are visited by the same tourist group, travelling by personal means of conveyance. Interstingly the most common factor of the mentioned comparision proved to be the cheap lodging unit. In some cases tourists appeal to their aquantance and relatives in ordere to reduce their lodging costs.

This study proves that the lodging units do not offer enough attractive activities, programmes for the tourists that want to spend their leisure time. But besides that there is also a need for organising hiking activities with informational, scientific or even sports purposes for the younger generations. This way the need for lodgings would grow and this would finally have a positive impact on the economic and social level.

Chapter V – Exploitation forms defined by the Leisure and Sports Tourism – this chapter is the principal chapter of the present Phd Thesis. It focuses on all the possibilities of leisure and sports, especially Extreme Sports in the Central Zone of the Eastern Carpathians. The motosports (motocross, atv's, motor boats etc.) play an important role in the Sports Tourism, they are however excluded from this research work due to the fact that they represent a dangerous air and ear pollution factor for the fauna especially in the protected zones.

Out of all tourism forms the Mountain Tourism is one's best way to recreate its physical and psychical resourses after the exhausting every day activities. The Mountain Tourism defines an important tourism-element that combines through its certain activity-profile the two station categories including the diversification tendency of the station activities and their polifunctionality but also the mountain with its special morpho-landscape (altitude, morpho-elements, energy, slope etc.) defines the tourist circuit.

The Mounatin Tourism is divided in several categories: Winter Sports Tourism, Itinerary Mountain Tourism, Trekking, Hiking, Sports Tourism, Alpinism Tourism etc.

In the Central Zone of the Eastern Carpathians multiple Sports Tourism activities can be practiced under optimal circumstances being grouped - depending on the certain season- in Winter Sports Tourism activities or in Summer Sports Tourism activities whereby the possibility of the not very old Extreme Sports branch must also be mentioned.

Two models are hereby presented that illustrate the forms of Summer and Winter Sports Tourism:

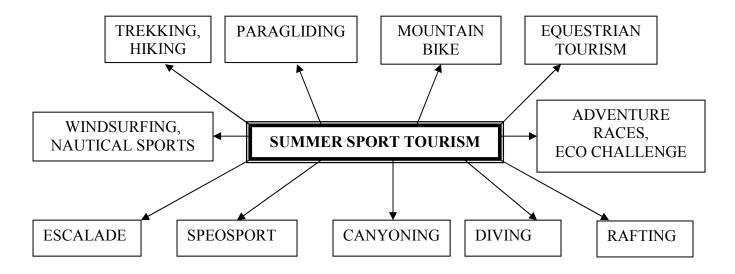


Fig. nr. 3 - *Forms of Summer Sports Tourism* (Model by Drăgoi, C. 2004 completed by the author)

Trekking, Hiking - representing important forms of Summer Sports Tourism - can be easily practiced in this zone by reason of the logging roads network, clear paths and traces defining a distance of 5347,3 km. These are allocated along the mountain massives, where the fewest marked routes are found in the Tarcău-Goşmanu Mountains(6) while the most in the Călimani Mountains(29) and their total number rises to 205 routes with 423 variants.

The thesis presents in a detailed manner the most important routes marked adequately defined by the starting and finnishing point.

The next subject to present is the *Alpinism Tourism*. According to the performed research the Central Zone of the Eastern Carpathians presents an enourmous potential for alpinism and escalade. The most escalade routes are found in the Hăghimaş Mountains, the zone

of Cheile Bicazului and Cheile Şugăului, in the Rarău Mountains with defined routes on the Pietrele Doamnei, Piatra Şoimului, Piatra Mare and finally in the Perşani Mountains the Cheile Vârghişului with 10 defined routes also well arranged for speo-alpine techniques schools (orginasing SAT courses and courses for advanced -life-guards).

Tabel no. 1. – Number of escalade and alpinism routes in the zone of the Eastern Carpathians

No	Mountains	Location	Nr. of routes
1.	Hăghimaş Mountain	Bicaz Gorge	199
		Şugău Gorge	
2.	Rarău Mountain	Doamnei Stones	
		Şoimului Stones	50
		Piatra Mare	
3.	Perşani Mountain	Vârghiş Gorge	10
		TOTAL	259

Speotourism is also an important branch. Just in the Central Zone there are catalogued more than 200 cavities. The important ones are to find in the Cheile Vârghişului and the most presentive is the Big Cave (Peştera Mare) in Mereşti that defines a longituide of 1527m. Besides the mentioned ones there are catalogued 125 undeground holes.

The only cave open for the public with specialized guides is the Şugău Cave in Voşlobeni. It attracts an annual flux of more than 5000 tourists in spite of being only defined by a local interest objective.

The thesis presents the Caves in the Rarău Mountains, the zone of Borsec and the volcano or pseudo carst in the Călimani Mountains.

Mountain biking – is an Extreme Sports branch that can be practiced on the logging roads and the marked tourist paths.

Rafting – is a nautic sport activity of riding on a raft over rough, dangerous parts of a fast-flowing river and is also categorized as an Extreme-Sports form. The thesis names three important rivers on that rafting can be practiced: Mureş, Olt and Bistriţa. In the spring time when the snow melts and the rivers are defined by an encreased river debit this sport can be practiced also on the river's extended parts.

In the following tabel the optimal rafting rivers are presented:

Tabel no. 2 – Rafting practice potential on the rivers of the Eastern Carpathians

No.	River	Betveen locations	Length
1	Olt	Tuşnadu Nou – Băile Tuşnad – Bixad	12,6 km
2	Mureş	Toplița – Stânceni – Lunca Bradului –	42 km
		Răstolița – Deda	
3	Bistrița	Dorna Arini – Sunători – Chirili – Crucea –	45 km
		Holda - Broșteni	

Canyoning – represents the sports and leisure activities. This particular branch is by some authors defined as an aquatic sports-form while others consider it as an indvidual sports-form. It is a new discipline that appeared in the 80's and invented by a group of french speleologists. In the beginning - seen from the technique angle - it was divided into escalade and speleology defining it as "getting-over" and "climbing-down" the streem and creek defined canyons.

In contrast with speleology the getting-down in the cave presupposes also the climbingup to the surface while by canyoning there is just one direction, namely the course defined by the downstream.

There are several "Canyoning Paradises" in Cheile Bicazului and its precincts, Cheile Lapoşului, Bicăjelului, Cupaşului, Pârâul Oii, Pârâul Sec, Pârâul Ecem etc., and in Ceahlău (Duruitoarea Cascade).

Windsurfing – this sport is involving over water travel on a small board powered by aeolian acting on a single sail. It is necessary to have a special training and balance skills in order to practice the windsurfing.

The Central Zone of the Eastern Carpathians presents ideal places to practice this sport as the Izvorul Muntelui Lake, Sfânta Ana Lake, Poiana Uzului Lake, the Frumoasa Lake and the Colibita Lake (barrier lake) in Bălan.

Diving – the Diving Tourism is relatively poor in the Carpathian zone. This activity is practiced in the sea, however there are more and more diving activities to notice in the mountain lakes. Attracted to an entire new world being rich in colours and its harmless inhabitant

population one can find peace and seise the sensation of imponderability known by the astrounauts.

Besides the Saint Ana Lake where diving is officially practised there are the Izvorul Muntelui Lake, the barrier lake Colibita (Bălan), Frumoasa Lake and the Poiana Uzului Lake.

Equestrian Toursim – is a popular form of Leisure Tourism with a reduced impact on the environment, similar to the cyclotourism, representing a mean of transportation passing long distances. Equestrian Tourism is also very popular on the international level defining a gigantic national potential considering that the horse represents a traditional mean of transportation in Romania being used in all the rural localities.

There are many offers presented by different pensions from Vatra Dornei, the Harghita Mountains, the Ilvelor zone where 5 day - trips (lodging included) are organized.

Paragliding – some newly appeared activities in the mountain zone such as the paragliding that presents a reduced activity by reason of a relative restrained public. This activity shows however a slow development. Certainly there are certain risc, cost and time barriers that need to be beaten and mostly there has to be an optimal practice space that are hard to find. Such places can be found in Bălan, Şumuleu Ciuc, Lunca de Jos, Ozun.

The following table presents the Winter Sports Forms:

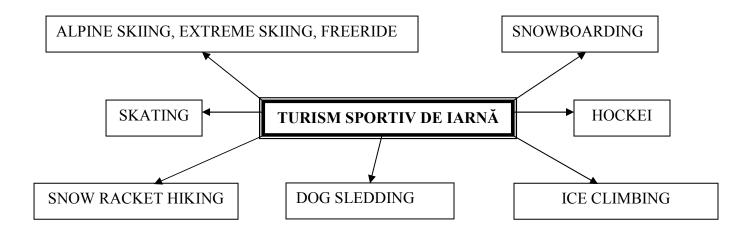


Fig. nr.4 - Winter Sports Forms (Model by Drăgoi, C. 2004 completed by the author)

Alpine Skiing and Snowboarding – represents the principal form of the romanian mountain tourism. Romanian tourists but also international ones practice this sports discipline in the mountain routs or near the chalets and altitude hotels that offer proper skiing conditions.

These routs are properly indicated, secure and assisted by rescue-teams. The routes are modern and fitted with cable transport installations. Seven out of thirtyfive are defined by nocturne lighting. The total route longitude is 23.728 m. long.

Skiing Tourism defines also Ski de Fond, Nordic Skiing (practiced on the marked snow-bound paths and traces) and Extreme Skiing - also called Freeride – whereby skiing is practiced in unconventional, more dangereous abrupted zones representing a higher risc for the participants.

Snow Racket Hiking – the ampleness of this very activity is intensively confirmed from year to year. Its success and its popularity is defined by the interest in feeling the freedom on the snow-bound paths. It represents a direct competition for the Ski de Fond due to the fact that it does not require any particular technique hence ther is no need for a certain training. Snow Racket Hiking is the best hiking option in the mountains in snowy winter days. It is considered that its success will compete with the success of the Summer Hiking.

Ice Climbing – is an alpinism alike activity. It defines ascensions on ice flanks but also extreme diffcult technical ascensions. The new popular form of ice climbing presupposes ascensions on frozen falls, ice stalactites and snow-bound cliffs.

The perfect places for such activity are fair in zones with waterfalls defined by adequate water debits that freeze in winter-time when the temperature gets low, so the best places are in the freezing mountain zones and zones above a certain altitude.

Dog Sledding – this sport appeared in Romania in the last millenium - especially - in the central zones of the country. The central zones are Miercurea Ciuc, Odorheiu Secuiesc, Bălan. The first organized sledding competitions started in these centers dating back to the last millenium. The most important zones where this sport is practiced today are Borsec, Miercurea Ciuc, Bălan, Sânmartin and Odorheiu Secuiesc.

Chapter VI – Economic Aspects of the Leisure and Sports Tourism

The sixth chapter presents the necessary equipment for practicing the Mountain Leisure and Sports Tourism (including the Extreme Sports due to its potential). Hereinafter the thesis presents the costs of the certain equipments but also the sports practicing costs considering their forms, particular-practicing, alone-practicing and practicing with friends or considering the existence of special offers from Mountain Organisations or Sports Associations, Sports Clubs or

other sources that would asign such services to the tourists co-working with the lodging units in order to offer them advertising programmes and recreation in the nature.

Tabel no. 3 – Mountain Sport Practice Costs

Sport	Individual practice price	Tourist offerts
Trekking	800 RON	15 – 20 RON
EscaladE	3400 RON	400 – 900 RON
Speosport	4500 RON	8 – 20 RON
Mountain bike	2600 RON	-
(MTB)		
Rafting	1200 - 16000 RON	30 - 100 RON
Canyoning	4000 RON	100 RON
Windsurfing	900 – 2000 RON	-
Diving	12000 RON	227 RON
Equestrian tourism	-	50 – 800 RON
		1500 €
Paragliding	1200 – 4000 RON	80 – 200 RON
Adventrue race		3800 RON
Ski, snowboard	2000 RON	-

Chapter VII – Ecological and Legislative Aspects of the Leisure and Sports Tourism –

The thesis startied with the statement that the relationship tourism-environment plays an important role by the environment protection and conservation representing the primar condition of the tourism progress and development. This bound is complex and progresses in two opponent directions. The natural environment with its components represents the basic resources of the tourism but on the other the fact must be mentioned that the tourist activity has a positive and also a negative influence on the ecological environment by modifying its compound elements.

The thesis approaches legislative aspects considering the leisure activities and the environment protection respectively the subject mountain environment protection. So in the following there are some remarked consquences of the wealth absence:

- a) visible erosions in the high zones of the mountains platforms due to the acces of the ski-tracks, mechanical installations (cable transport), to intensive despaturage etc.
- b) forest degradation through uncontrolled clearence
- c) natural landscape degradation due to economical exploitations (mines, construction rocks, forest area works)
- d) presence of tourist waste

- e) the multitude of the fire places on hills and valleys
- f) irrational wood (deal and other) and forrest felling
- g) inappropriate maintenance of the paths and tourist routs, phenomenon with direct aspects on the surrounding environment
- h) control-lack of the tourist activities and environment protection norms
- i) absence of a proper culture and education concerning the Mountain Tourism (considering the youth).

Chapter VIII – Tourism planning and land development models for the Leisure and Sports Tourism

This chapter presents a tourism planning and land development model for the Leisure and Sports Tourism for the Zone of Cheile Bicazului because this region structures the necessary potential in order to define it as a model that can be applied in other climatic or balneoclimatic stations considering the planning and development possibilities.

Chapter IX – Regional division of the Central Zone of the Eastern Carpathians for the Leisure and Sports Tourism

The regional touristic division of Romania is the result of the gouvernamental decision and plans to implement a new Direct Tourism Development and Financing Strategy on behalf of a programme made on the basis of the needs of the regional decision factors.

This chapter presents a touristic regional division important for the Leisure and Sports Tourism, hence the following regions must be mentioned: zone of the volcano mountains, the Perşani Mountains, Baraolt Mountains, Bodoc Mountains, the zone of Giumalău-Rarău, Bistricioarei, Giurgeului, Stânișoarei and Ceahlău; the Hăghimaş Mountains; Ciuc Mountains, the zone of Nemira, Tarcăulu, Goşmanu; zone of volcano barrier depressions and from the sports angle the karst zone — speotourism potential; the zone with Extreme Sports Tourism potential and the National Park zones.

Chapter X – Conclusions and development perspectives

The present Phd Thesis with the title "Sports and Leisure Tourism in the Central Group of the Eastern Carpathians" results a scientific research work on the leisure and sports potential of the studied area. The main goal is to analyze the the current structures that define all the possibilities that the tourists have in order to practice the mentioned activities elevating the communications and lodging infrastructure but also involving the current economical aspects.

A SWOT Analyses is presented whereat the most important featuring points of the studied region are accentuated. These are the following:

Strengh points:

- Diversified relief, great nature's potential
- Easy territory access
- Density of the localities
- Tourism possibilitiesPosibilități etc.

Weaknesses points:

- Excessive water pollution
- Tourist zone pollution
- Precarious state of the roads and communications infrastructure
- Dissolution of lodging units
- Wrong tourist attitude (misinterpretation of the tourism phenomenon)

Opportunities:

- Extreme Sports potential exploitation
- Interaction between the lodging units and leisure services
- New sport disciplines planning
- Running European Development Programmes

This chapter presents new mountain tourism development possibilities for the Leisure and Extreme Sports with reduced costs and minimal nature implication. New practices and sports attractions can be obtained in order to attract the tourists that long for adventures in the nature. As a conclusion the fact must be mentioned that the studied area presents an important sports (also Extreme Sports) and leisure potential. The objective and the given task is to find the adequate partners as the authority representatives, sports associations, lodging units leaders in order to exploit this nature given potential maximally with a low budget and gaining not just economical profit but also resulting a higher level of health factors, increasing the general culture by the obtained guide-infos and finally consolidating the love for nature and its beauty that actually increases our human value.

LITERATURE

- 1. Addison, G. (2000)— Whitewater Rafting—The Essential Guide to Mastering the Art, New Holland Publisher (UK) Ltd.,
- 2. Albota, M. (1980) *Colecția Munții Noștri The Perșani Mountains, Tourist Guide*, Editura Sport Turism, București,
- 3. Balint, Gh. (2005) *Ski Teaching Theoretical and Methodical Bases* Editura Tehnopress, Iași
- 4. Barabaş N., Rusun T. (1979) Tourism Course, S, Cluj Napoca,
- 5. Bartos, E. Zs. (2008) Map of Sugău Cave
- 6. Baticu N., (1981)- Memoirs of an Alpinist, Editura Sport-Turism, Bucureşti,
- 7. Bâra, I., Constantin, G., (1981)— *Bicaz Lake and its precincts*, Editura Sport-Turism, București,
- 8. Berbecaru B., Botez M. (1977)– *Tourism Planning Theory and Practice*, Editura Sport-Turism, Bucureşti,
- 9. Berger, Karen (2005) *Eyewitness Companions Hiking*, Dorling Kindersley Limited, London
- 10. Benedek, J., Dezsi, Şt. (2006) *Socio-Territorial Analysis of the Romanian Rural Tourism Regional and Local Development*, Editura Presa Universitară Clujeană,
- 11. Bîrlădeanu. V., (1969) The Trotuş Lands Tourist Guide, Editura Meridiane,
- 12. Bleahu, M., (1974) Karst Morphology, Editura Științifică, București,
- 13. Bleahu, M., (1982) Karst Relief, Editura Albatros, Bucuresti,
- 14. Bodea, G., (1981) The Legends of Rarău, Editura Junimea, Iași,
- 15. Bonifaciu, I. S. (1997) Romania Tourist Guide, Editura Garamond, Bucureşti,
- 16. Boticu, N., (1984) On the Carpathian Ridges, Editura Sport-Turism, Bucureşti,
- 17. Botoi, I., Ichim, I. (1974) *Motherland's Counties Patriei, Neamţ Conunty*, Editura Republicii Socialiste România, Bucureşti,
- 18. Brânduş, C., Grasu, C., (1987)— Our Mountains Collection, Tarcău Mountains, Tourist Guide, Editura Sport-Turism, București,
- 19. Bretonean, M., (1981)— *Underground Water Sources, nature's most important fortune* Editura Ceres, Bucureşti,

- 20. Buta, I., (1976)— *Bistrița-Năsăud County Tourist Guide*, Editura Sport-Turism, București,
- 21. Cândea, Melinda., Erdeli G., Simion T., (2000)- *Romania Tourist Potential and Tourism*, Editura Universității din București,
- 22. Cândea, Melinda, Erdeli, G., Simon, Tamara, Pepteanu, D. (2003)— *Tourist Potential in Romania, Tourism Planning and Land Development,* Editura Universitară, București,
- 23. Cândea, Melinda, Bran Fl. (2001)— *Romanian Geographic Space Administration, Land-Planning and Development,* Editura Economică, București,
- 24. Chiorean, P. E., Trâmbiţaş, K., Gyorgy, Moldovan, I. (1980)– *Motherland's Counties, Mureş Monography*, Editura Sport-Turism, Bucureşti,
- 25. Ciangă, N., (2001)— *Romania. Tourism Geography (I. Part)*, Editura Presa Universitară Clujeană,
- 26. Ciangă, N., (2006)— *Romania. Tourism Geography (I. Part)*, Editura Presa Universitară Clujeană,
- 27. Ciangă, N., (1998)— Tourism in the Eastern Carpathians, Study on the Human Geography second edition, Editura Presa Universitară Clujeană,
- 28. Ciangă, N., (1980)— Aspects Tourist Traffic Aspects in the Central Group of the Eastern Carpathians, Editura Studia Universitatis Babeș-Bolyai, Cluj Napoca,
- 29. Ciangă, N., Dezsi, I., (2007) *Tourism Planning*, Presa Universitară Clujeană, Cluj Napoca
- 30. Cocean, P., (1997) Romanian Tourism Geoography, Editura Focul Viu, Cluj Napoca,
- 31. Cocean, P., (1995) Romanian Caves. Tourist Potential, Editura Dacia, Cluj Napoca,
- 32. Cocean, P., Gheorghe Vlăsceanu, Bebe Negoescu (2005)— *General Tourism Geography*, Meteor Press
- 33. Comescu, I., (1998) *Tourism*, Editura Economică, București,
- 34. Coste, I., (1982) Man, Biosphere and Natural Resources, Editura Facla, Timişoara,
- 35. Cristea, E., (1978)— Our Mountains Collection— Hăşmaş Massive and the Red Lake Station, Tourist Guide, Editura Sport Turism,
- 36. Cristea, E., Lavrovici, E., (1980)— *Mountains and Fotography*, Editura tehnică, București,
- 37. Csösz, J., (1996) Mountain Agrotourism, Editura Mirton, Timişoara,

- 38. Decei, P., (1981)– *Mountain lakes. Hikking and Fishing*, Editura Sport-Turism, București,
- 39. Decei, P., (1983)- On Carpathian fields and valleys, Pub. Albatros, Bucureşti,
- 40. Dénes, I., (2002) The world of caves in Szeklerland, Pub. T3, Sfântu Gheorghe,
- 41. Diaconescu, V., (1985)— *Botanical Gardens in Romania*, Editura Științifică și Enciclopedică, București,
- 42. Dincă, I. (2004) Waters and landscapes in the Căliman Mountains, Editura Universității din Oradea,
- 43. Dinu, Mihaela, (2002)— *Tourism Geography*, Editura Didactică și Pedagogică, R.A. București,
- 44. Donovici, Ş., (1989) Aspects of the Tourism Activity, Pub. Litera, București,
- 45. Drăgan, I., (2002) Sports Medicine, Pub. Medicală, București,
- 46. Drăgan, I. (1978) Organism rearrangement after effort, Pub. Sport-Turism, București,
- 47. Drăgoi, C-C., (2006)- *Tourism and sports activities in the mountains*, Editura EduSoft, Bacău,
- 48. Dumitrescu, M., (1985) The charm of hiking, Pub. Sport-Turism, Bucureşti,
- 49. Erdeli, G., Istrate I., (1996) *Romanian tourist potential*, Editura Universității din București,
- 50. Erdeli, G., Istrate I., (1996) Tourist arrangaments, Editura Universității din București,
- 51. Frazzei, F., (2004) Mountain Tourism Manual, Editura Cartea Universitară, București,
- 52. Froțiu, Al. (1987) Course of tourism și orientation, IEFS, București
- 53. Ganea, I. V. (2006) Leisure Management in the nature, Pub. Napoca Star,
- 54. Gâștescu, P. (1971) Lakes of Romania, Pub. Academiei R.S. România, București,
- 55. Gheorghe, I. (1995) *Ceahlău in the romanian spirituality*, Editura Mesagerul, Cluj Napoca,
- 56. Giurgiu, V. (1978) Forest Maintenance, Pub. Ceres, București,
- 57. Glăvan, V. (2000) Tourism in Romania, Pub. Economică, București,
- 58. Goran, C. (1982) Sistematic Catalogue of the Romanian Caves, București,
- 59. Grigore, M. (1989) Canyon type passeses, gorges and valleys in Romania, Editura Științifică și Enciclopedică, București,
- 60. Heintz, D., (1975) Orientation, the belowed forest sport, Pub. Sport-Turism, București,

- 61. Horváth, A. (2002) *Transilvania's mountains. Mountains* of *Harghita*, Pallas-Akadémia könyvkiadó, Csíkszereda
- 62. Ielenicz, M., Comănescu, Laura (2006) *Romania's tourist potential*, Editura Universitară, București,
- 63. Ielenicz, M., Vlăsceanu, Maria (1989)— *The baths of Tusnad*, Pub. Sport-Turism, București,
- 64. Ionescu, I. (1999) *Tourism Economic, social and cultural phenomenon*, Editura Oscar Print, București,
- 65. Kargel, K. (1981)– *Alpinism The mountains sport technique*, Editura Sport-Turism, București,
- 66. Kisgyörgy, Z., Kristóf, Á., Rosner, H. (1982) *The baths of Bálványos*, Editura Sport-Turism, Bucureşti,
- 67. Lascu, C., (2006) Romanian Caves Guide, Romanian Caves Guide, Editura Hose of Guide, Bucureşti,
- 68. Lascu, C., (2006) *Adevntur tourism Guide, Adventure Guide*, Editura Hose of Guide, București,
- 69. Mac, I. (2000) General Geography, Pub. Europontic, Cluj-Napoca
- 70. Maftei, I. (2003) Mountain tourist ABC, Editura Polirom, Bucureşti,
- 71. Marcu, O., Racz, Z., Cioacă, A. (1986) Our Mountains Collection Harghita Mountains, Tourist Guide, Editura Sport Turism, București,
- 72. Matei, Elena, (2004) Ecotourism, Pub. Top Form, Bucureşti,
- 73. Matei, I. (1982) The great adventure of skiing, Pub. Albatros, București
- 74. Mitruţ, D. (2004) Applied Meteorology, Pub. Media, Bacău,
- 75. Mohan, Gh., Ardelean, A., Georgescu, M., (1996) Reservations and natural monuments in Romania, Pub. Scaiul, Oradea,
- 76. Monea Gh., Zamora, Elena (1998) *Sport Bases Planning* Universitatea Babeş-Bolyai, Cluj Napoca,
- 77. Morariu, T., Buta, I., Maier, A. (1972) *Motherlands Counties*, *Bistrița-Năsăud County*, Editura Republicii Socialiste România, București,
- 78. Mutusz P. L., (1990) First aid in holiday accidents, Editura Sport-Turism, București,

- 79. I., Iaţu Mountain, C. (2003) Tourism Geography: Concepts, Methods and Space-Temporal forms of manifestations, Editura Sedcom Libris, Iaşi,
- 80. Nastoiu, I. (1980) Traveller's Sanitary Guide, Editura Ceres, București,
- 81. Naum T., Butnaru, E. (1969) *Căliman Bârgău Tourist Guide*, Editura Consiliului Național pentru Educație Fizică și Sport, București,
- 82. Naum, T., Butnaru, E. (1989) *Mountain monogrphies, Căliman Mountains*, Editura Sport-Turism, București,
- 83. Naum T., Butnaru, E. (1989) Căliman Mountains, Pub. Sport-Turism, București,
- 84. Neacşu, N. (2000) Tourism and its durable development, Editura Expert, Bucureşti,
- 85. Nicolau, Sanda, Simpliceanu, V., Popescu, D., Iacomi, Gh. (1961)— *Ceahlău, Tourist Guide*, Editura Uniunii de Cultură Fizică și Sport, București,
- 86. Oancea, C., Swizewski, C., (1983) Our Mountains Collection, Rarău Giumalău Mountains, Editura Sport Turism, București,
- 87. Orghidan, T., Negrea, Şt., Racoviță, Gh., Lascu, C., (1984) *Caves in Romania*, Editura Sport Turism, București,
- 88. Panaite, Ludmila (1974) *Economic-Geographyl Research Methodology*, Universitatea din București, Facultatea de Geografie, Centrul de multiplicarea a Universității din București,
- 89. Petrea, Rodica (2004) Rural Tourism în the Apuseni Mountains, Pub. Universității Oradea,
- 90. Petrea, Rodica, Petrea, D. (2000) *Rural Tourism*, Editura Presa Universitară Clujeană, Cluj Napoca,
- 91. Pintilie, R. (1980) *Motherlands Counties, Bacău Monography*, Pub. Sport-Turism, București,
- 92. Pişota, I., Mihai Elena, Iovănescu Maria (1975) *Motherlands Counties, Covasna County*, Editura Republicii Socialiste România, București,
- 93. Pişotă, I., Zaharia, Liliana, Diaconu, D. (2005) *Hydrology*, Editura Universitară, București,
- 94. Pop, E., Sălăgeanu, N., (1965) *Nature monuments in Romania*, Editura Meridiane, București,

- 95. Pop, Gr. P. (1997) *Romania, Hydroenergetic Geography*, Editura Presa Universitară Clujeană, Cluj Napoca
- 96. Pop, Gr. P. (2000) *Carpathians and Subcarpathians in Romania*, Editura Presa Universitară Clujeană, Cluj-Napoca,
- 97. Pop, Gr. P. (2006) Carpathians and Subcarpathians in României, Second revised and completed edition, Editura Presa Universitară Clujeană,
- 98. Popescu, A., Ursulescu, I. N. (1977) *Vatra Dornei (Little Tourist Guide)*, Editura Sport-Turism, București
- 99. Povară, I., Goran, C., Gutt, W. F. (1990) *Speology, Practical Guide* Editura Sport-Turism, București,
- 100. Preda, I. (1990) *The mountain Beauty and Education*, Editura pentru turism, București,
- 101. Pufulete, R., Dumitrescu, C. (1987) *Toplița (Little Tourist Guide)*, Editura Sport-Turism, București,
- 102. Pusztai, S., Enikő, Zsigmond (2008) 450 Transylvanian Tours, Pub Kornétás, Budapest
- 103. Rațiu, C., (1995) Orientation Inception Method, MAPN, București,
- 104. Roşu Al., Ungureanu I., (1977) Geography of the surrounding environment, Editura didactică și pedagogică, București,
- 105. Rusu, C., Talabă, I., Lupașcu, Gh., (1992) *Our Mountains Collection Ciuc Mountains, Tourist Guide*, Pub. Casa Editorială pentru Turism și Cultură ABENOA, București,
- 106. Rusu C., Talabă I., Lupașcu Gh. (1992) *Ciuc Mountains, Tourist Guide*, Editura Abeona, București,
- 107. Scurtu I., Minuţ A., (1978) Bistriţei Valley, Pub. Sport-Turism, Bucureşti,
- 108. Sîrbu Gh., Pop S. (1977) *Covasna County Tourist Guide*, Editura Sport-Turism, Bucureşti,
- 109. Sorocovschi, V. (2008) *Climatology și Bioclimatic Application in Tourism*, Editura Casa Cărții de Știință, Cluj Napoca,
- 110. Sorocovschi, V. (2002) *Hydrology*, first part, Pub. "Dimitrie Cantemir" Târgu Mureş,
- 111. Surd, V. (1993) Introduction in the Rural Geography, Pub. Interferente, Cluj Napoca,
- 112. Surd, V. Bold, I., Zotic, V., Chira, Carmen (2005) *Territory and Technical Infrastructure Planning*, Presa Universitară Clujeană,

- 113. Szekeres, A., Neag, V. (1979) *Motherlands Counties, Harghita Monography*, Editura Sport-Turism, București,
- 114. Stănescu, I. (1976) Colecția Munții Noștri Ceahlău Massive, Tourist Guide, Editura Sport Turism, București,
- 115. Tercafs, R. (2003) *Underground Domain Protection*, translation by Oana Moldovan, Presa Universitară Clujeană, Cluj Napoca,
- 116. Ujvari, I. (1972) Romanian Water Geography, Pub. Științifică, București,
- 117. Văcărasu, Gh. (1980) *Trotușului Valley*, Editura Sport-Turism, București,
- 118. Viehman, I. (2004) *General Speology*, Editura Presa Universitară Clujeană, Cluj Napoca,
- 119. Walter, K. (1988) Roads to culms: Alpine routes in the Carpathians, Editura Sport-Turism, București,
- 120. Walter, K. (1976) Alpine routes in the Carpathians, Cover, Sketches, Maps and Caricatures, Editura Sport-Turism, Bucureşti,
- 121. Wild, F., Szaniszló, J. (1978) Mountainers Book, Pub. Kriterion könyvkiadó, Bucuresti,
- 122. Wilfred, E. Sch. (1994) *Harghita Mountains, Geomorphologic Study*, Editura Academiei Române,
- 123. Xántus, L., Xántus, Juliánna (2004) *Mountains of Transylvania, Gyergyó Snowies*, Pallas-Akadémia könyvkiadó, Csíkszereda,
- 124. Xántus, L., Xántus, Juliánna (1999) Mountains of Transylvania, Hagymás Snowies and the Gyilkos Lake Surroundings, Pallas-Akadémia könyvkiadó, Csíkszereda,
- 125. Xántus, L., Xántus, Juliánna (2003) *Mountains of Transylvania, Kelemen Snowies*, Pallas-Akadémia könyvkiadó, Csíkszereda,
- 126. Xántus, L., Xántus, Juliánna (2004) Mountains of Transylvania, Tar-kő Mountain and the region of Gyimes, Zotic, V. (2002), Climatic premisses of the Tourist Space Organisation of the Southern Carpathians, Pallas-Akadémia könyvkiadó, Csíkszereda,
- 127. Zotic, V. (2002), Climate premises of space organization in Southern Carpathians, Editura Presa Universitară Clujeană, Cluj-Napoca
- 128. Zsigmond, Enikő (2004) *Mountains of Transylvania, Csíki Snowies and Gyimes Valley*, Pallas-Akadémia könyvkiadó, Csíkszereda,

- 129. Zsigmond, Enikő (2004) Mountains of Transylvania, Csomád Group, St. Anne Lake and its region, Pallas-Akadémia könyvkiadó, Csíkszereda,
- 130. Zsigmond, Enikő (2004) Mountains of Transylvania, Csomád Group, Tusnád-bath and its region, Pallas-Akadémia könyvkiadó, Csíkszereda,
- 131. X X X (1983) *Romanian Geography I Fizical Geography*, Editura Republicii Socialiste România, București,
- 132.X X X (1987) Romanian Geography II Romanian Carpatian and the Transilvanian Depression Editura Republicii Socialiste România, București,
- 133. X X X (1984) Romanian Geography I Human and Economic Geography, Editura Republicii Socialiste România, București,
- 134. www.adventurerace.ro
- 135. www.alpinet.org
- 136. www.carpati.org
- 137. www.cazaretransilvania.ro
- 138. www.fralpinism.ro
- 139. www.gyilkosto-adventure.com
- 140. www.h2o.ro
- 141. www.parapanta.ro
- 142. www.roclimbing.net
- 143. <u>www.see.at</u>
- 144. www.skimania.ro
- 145. www.turismguide.ro
- 146. www.turistinfo.ro
- 147. www.verticaladventure.ro
- 148. www.whitewater.ro
- 149. www.xsport.ro
- 150. www.xtrem.ro